# 160 ACRES McCOOK COUNTY LAND WEDNESDAY, MARCH 27TH AT 10:30AM -OWNER JARDING CELEBRATING FAMILY "We Sell The Earth And Everything On It!" 800.251.3111 | Marion, SD | WiemanAuction.com Wieman Land & Auction Inc., 44628 SD HWY 44, Marion SD 57043 AND FOUR GENERATIONS

# 160 ACRES OF JEFFERSON TOWNSHIP MCCOOK COUNTY LAND AT AUCTION

We will offer the following land at public auction located at the Wieman Auction Facility at Marion, SD on:

## WEDNESDAY MARCH 27<sup>TH</sup> 10:30 AM

**Property Location:** From the Fuel Mart Truck Stop on I-90 & 431<sup>st</sup> Ave go ½ mile south to 257<sup>th</sup> St. then go ½ mile east. Property is on the south side of the road. Watch for signs.

LEGAL: NE ¼ in 8-102-56, McCook County, SD.

- The FSA shows 127.74 acres tillable with soil rating of 70.2
- The balance of the land is in pasture, roadways and low lying area.
- 2023 RE taxes payable in 2024 are \$3,196.20
- Property in the Bridgewater-Emery School District 30-3

**TERMS:** Cash Sale with a 10% non-refundable down payment on sale day and the balance on or before May 1, 2024. A warranty deed will be provided. Title insurance will be utilized with the cost of Owner's Policy split 50/50 between buyer and seller. Buyer will receive farming privileges on sale day and full possession at closing. Seller will pay the 2023 RE taxes due in 2024 at closing. Buyer responsible for all 2024 taxes due in 2025. Closing to be held at Fink Law Office with closing fee split 50/50 between the buyer and seller. Sold subject to confirmation of the owner and any easement of record. Wieman Land & Auction Co., Inc. is representing the seller in this transaction.

For an information packet, go to <a href="www.wiemanauction.com">www.wiemanauction.com</a> or call 800-251-3111 and we will mail one to you. We invite you to inspect this great parcel of McCook County land at your convenience. The new buyer will get to farm this tract in 2024!

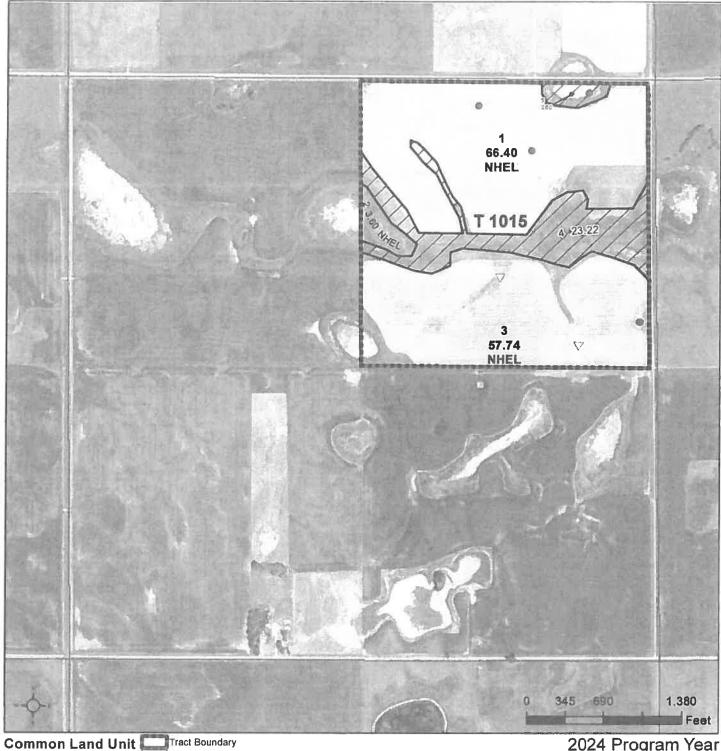
**NOTE:** Auction will be held at the Wieman Auction Facility near Marion, SD. Come prepared to buy!

#### JARDING FAMILY - OWNER

Wieman Land & Auction Co., Inc. Marion SD 800-251-3111 Auctioneers/RE Brokers www.wiemanauction.com Fink Law Office Mike Fink - Closing Attorney Bridgewater, SD 605-729-2552



## McCook County, South Dakota



PLSS

2024 Program Year Map Created December 28, 2023

Farm **651** 

#### Wetland Determination Identifiers

Restricted Use

Cropland

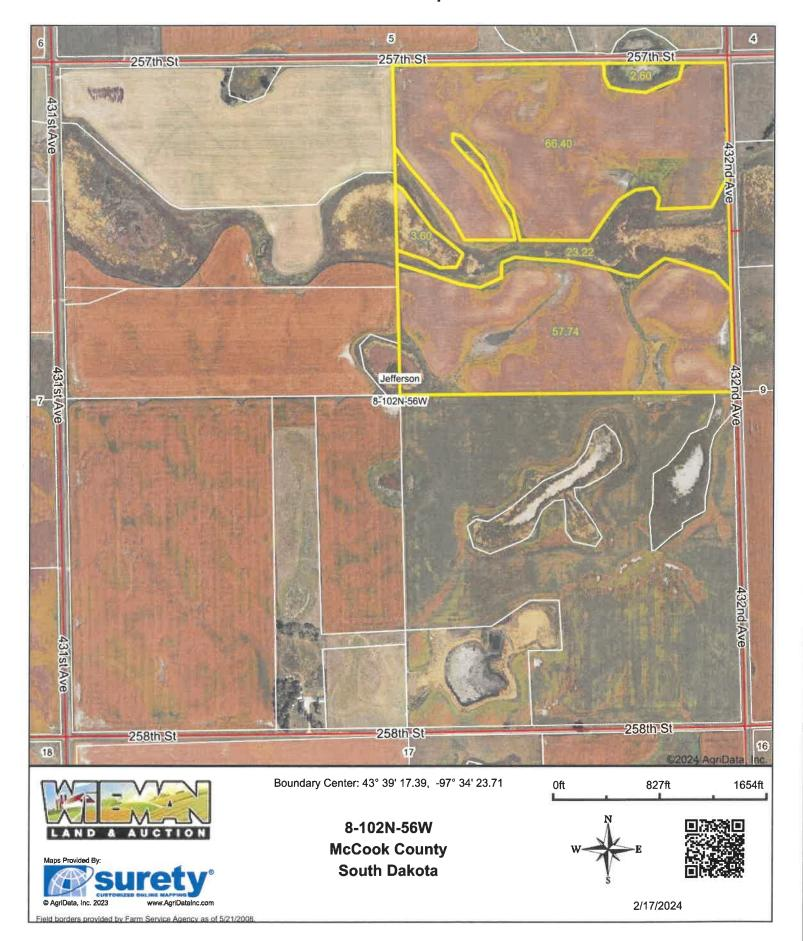
Non-Cropland

**Exempt from Conservation** Compliance Provisions

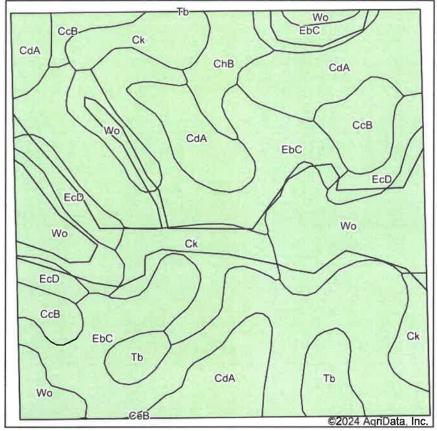
8-102N-56W-McCook


United States Department of Agriculture (USDA) Farm Service Agency (FSA) maps are for FSA Program administration only. This map does not represent a legal survey or reflect actual ownership; rather it depicts the information provided directly from the producer and/or National Agricultural Imagery Program (NAIP) Imagery. The producer accepts the data 'as is' and assumes all risks associated with its use. USDA-FSA assumes no responsibility for actual or consequential damage incurred as a result of any user's reliance on this data outside FSA Programs. Wetland identifiers do not represent the size, shape, or specific determination of the area. Refer to your original determination (CPA-026 and attached maps) for exact boundaries and determinations or contact USDA Natural Resources Conservation Service (NRCS).

# **Aerial Map**



# Soils Map





State: South Dakota

County: McCook
Location: 8-102N-56W
Township: Jefferson
Acres: 153.56

Date: 2/17/2024





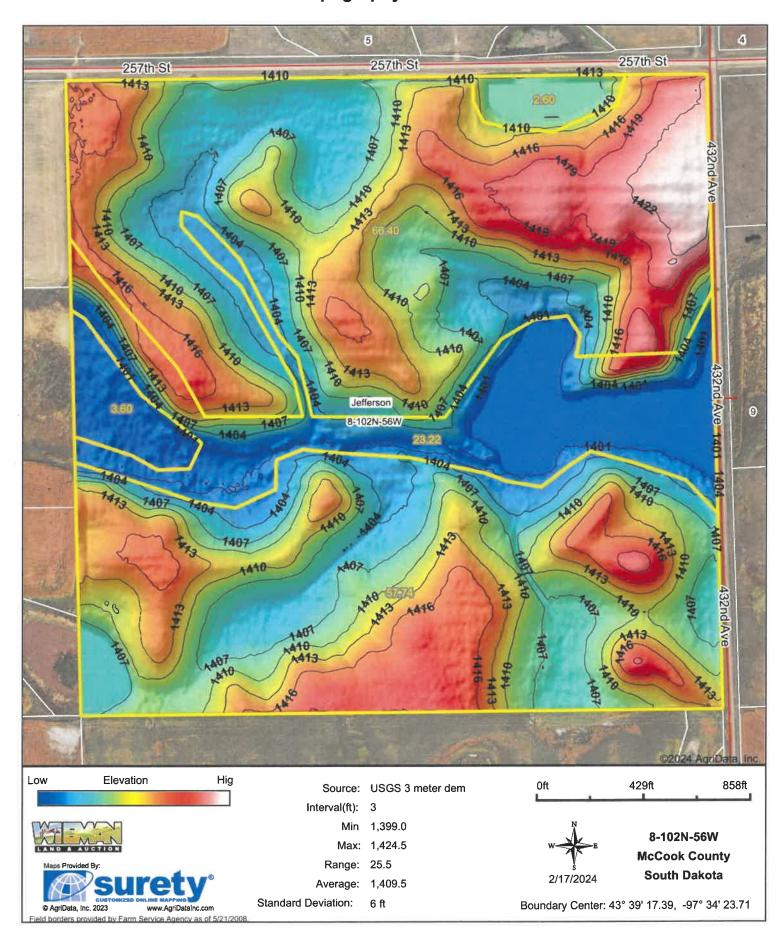


Soils data provided by USDA and NRCS.

Area S	ymbol: SD087, Soil Area Version: 25				
Code	Soil Description	Acres	Percent of field	Non-Irr Class *c	Productivity Index
EbC	Clarno-Ethan-Bonilla loams, 2 to 9 percent slopes	55.92	36.4%	Ille	69
Wo	Worthing silty clay loam, 0 to 1 percent slopes	27.65	18.0%	Vw	30
CdA	Clarno-Bonilla loams, 0 to 2 percent slopes	25.50	16.6%	lic	88
Ck	Crossplain clay loam	16.45	10.7%	llw	77
СсВ	Clarno loam, 2 to 6 percent slopes	9.12	5.9%	lle	82
EcD	Ethan-Betts loams, 9 to 15 percent slopes	8.03	5.2%	Vie	30
Tb	Tetonka silt loam, 0 to 1 percent slopes	5.92	3.9%	IVw	56
ChB	Clarno-Ethan-Bonilla loams, 1 to 6 percent slopes	4.89	3.2%	lle	78
СеВ	Clarno-Davison loams, 2 to 5 percent slopes	0.08	0.1%	lle	70
	Weighted Average 3.19				

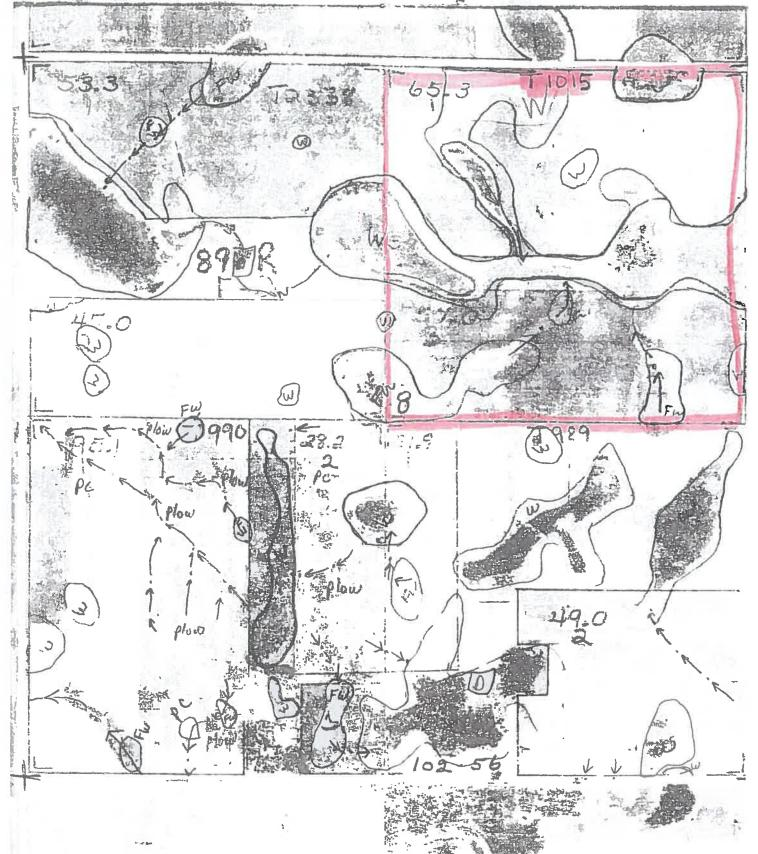
<sup>\*</sup>c: Using Capabilities Class Dominant Condition Aggregation Method

# **Topography Hillshade**



OF CAL WEI ND DETERMINATION for Highlighted Tracts Only

CALE



**SOUTH DAKOTA** MCCOOK

Form: FSA-156EZ

See Page 2 for non-discriminatory Statements

**United States Department of Agriculture** Farm Service Agency

FARM: 651

Prepared: 2/20/24 10:53 AM CST

Crop Year: 2024

#### Abbreviated 156 Farm Record

**Operator Name** 

: JARDING BROS JV-DAVID & TIMOTHY

CRP Contract Number(s)

: None

Recon ID

: None

**Transferred From** 

: None

ARCPLC G/I/F Eligibility

: Eligible

#### Farm Land Data

7 10 11 11 11 11 11 11 11 11 11 11 11 11									
Farmland	Cropland	DCP Cropland	WBP	EWP	WRP	GRP	Sugarcane	Farm Status	Number Of Tracts
153.56	127.74	127.74	0.00	0.00	0.00	0.00	0.0	Active	1
State Conservation	Other Conservation	Effective DCP	Cropland	Double (	Cropped	CRP	MPL.	DCP Ag.Rel. Activity	SOD
0.00	0.00	127.74	4	0.0	00	0.00	0.00	0.00	0.00

#### **Crop Election Choice**

ARC Individual	ARC County	Price Loss Coverage	
None	None	CORN, SOYBN	

#### **DCP Crop Data**

Crop Name	Base Acres	CCC-505 CRP Reduction Acres	PLC Yield	HIP
Corn	63.20	0.00	100	
Soybeans	58.20	0.00	32	

TOTAL

121.40

0.00

#### NOTES

**Tract Number** 

: 1015

Description

: B8 NE 8 102 56

FSA Physical Location

: SOUTH DAKOTA/MCCOOK

**ANSI Physical Location** 

: SOUTH DAKOTA/MCCOOK

**BIA Unit Range Number** 

**HEL Status** 

: NHEL: No agricultural commodity planted on undetermined fields

**Wetland Status** 

: Tract contains a wetland or farmed wetland

**WL Violations** 

: None

Owners

GARY JOSEPH JARDING, TIMOTHY JOHN JARDING, DAVID ANDREW JARDING

**Other Producers** 

: None

#### Recon ID

: None

#### **Tract Land Data**

Farm Land	Cropland	DCP Cropland	WBP	EWP	WRP	GRP	Sugarcane
153,56	127.74	127.74	0.00	0.00	0.00	0.00	0.0

SOUTH DAKOTA

Form: FSA-156EZ



**FARM: 651** 

Prepared: 2/20/24 10:53 AM CST

Crop Year: 2024

#### **Abbreviated 156 Farm Record**

Tract	1015	Continued	

State Conservation	Other Conservation	Effective DCP Cropland	Double Cropped	CRP	MPL	DCP Ag. Rel Activity	SOD
0.00	0.00	127.74	0.00	0.00	0.00	0.00	0.00

#### **DCP Crop Data**

Crop Name	Base Acres	CCC-505 CRP Reduction Acres	PLC Yield
Corn	63.20	0.00	100
Soybeans	58.20	0.00	32

TOTAL 121.40 0.00

#### NOTES

In accordance with Federal civil nghts law and U.S. Department of Agriculture (USDA) civil rights regulations and policies, the USDA, its Agencies, offices, and employees, and institutions participating in or administering USDA programs are prohibited from discriminating based on race, color, national origin, religion, sex, gender identity (including gender expression), sexual orientation, disability, age, marital status feamily/parental status income derived from a public assistance program, political beliefs, or reprisal or retaliation for prior civil rights activity, in any program or activity conducted or funded by USDA (not all bases apply to all programs). Remedies and complaint filing deadlines vary by program or incident.

Persons with disabilities who require alternative means of communication for program information (e.g., Braille, large print, audiotape, American Sign Language, etc.) should contact the responsible Agency or USDA's TARGET Center at (202) 720-2600 (voice and TTY) or contact USDA through the Federal Relay Service at (800) 877-8339. Additionally, program information may be made available in languages other than English.

To file a program discrimination complaint, complete the USDA Program Discrimination Complaint Form, AD-3027, found online at <a href="http://www.ascr.usda.gov/complaint\_filing\_cust.htm">http://www.ascr.usda.gov/complaint\_filing\_cust.htm</a> and at any USDA office or write a letter addressed to USDA and provide in the letter all of the information requested in the form. To request a copy of the complaint form, call (866) 632-9992. Submit your completed form or letter to USDA by (1) mail US Department of Agriculture Office of the Assistent Secretary for Civil Rights 1400 Independence Avenue, SW Washington, D.C. 20250-9410, (2) fax (202) 690-7442, or (3) e-mail program.htm

program.htm

program.printe@usda.gov.USDA is an equal opportunity provider, employer, and lender.

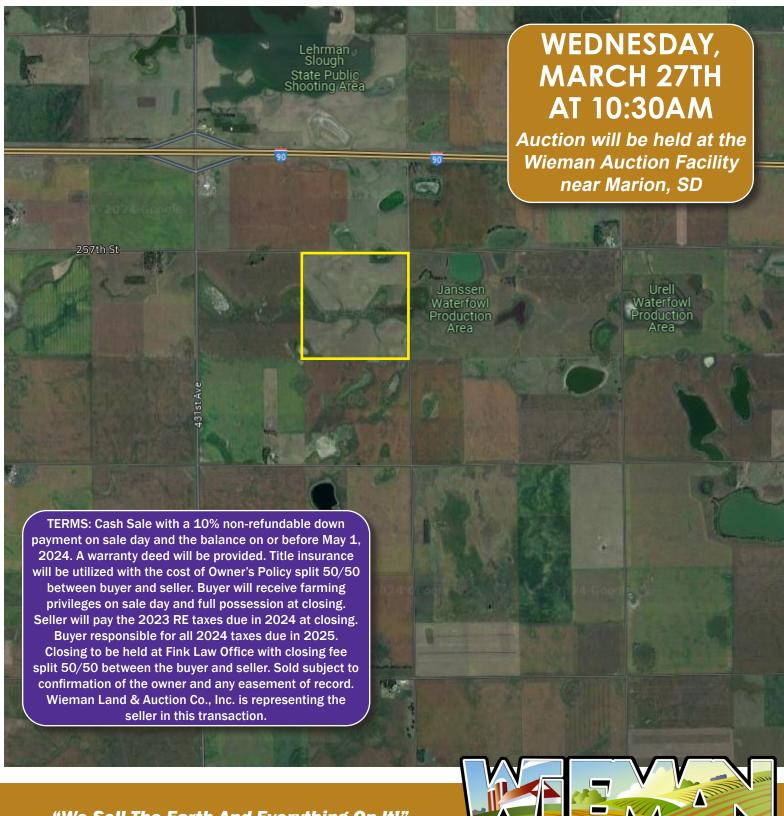






Notes	NOTES							

# 160 ACRES McCOOK COUNTY LAND



"We Sell The Earth And Everything On It!" 800.251.3111 | Marion, SD | WiemanAuction.com Wieman Land & Auction Inc., 44628 SD HWY 44, Marion SD 57043

LAND & AUCTION